

#### **PROJECT LAB**





## M.Tech.LAB





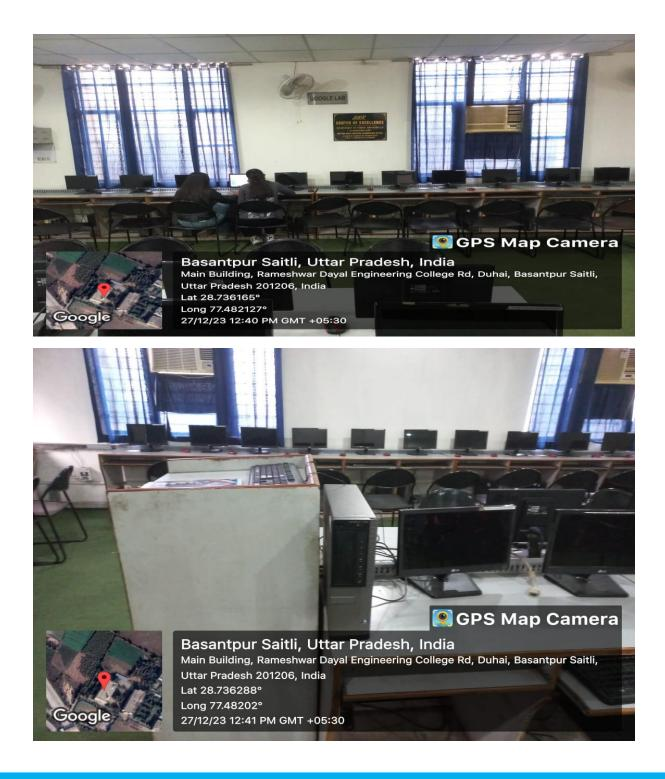


DBMS-LAB















NEERING

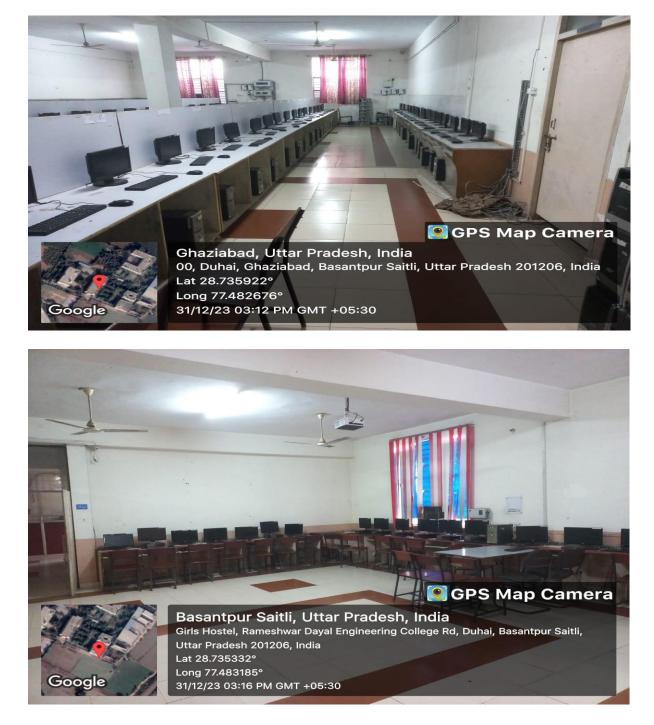
AZIAR

Ghaziabad, Uttar Pradesh, India 00, Duhai, Ghaziabad, Basantpur Saitli, Uttar Pradesh 201206, India Lat 28.735922° Long 77.482676° 31/12/23 03:13 PM GMT +05:30

💽 GPS Map Camera

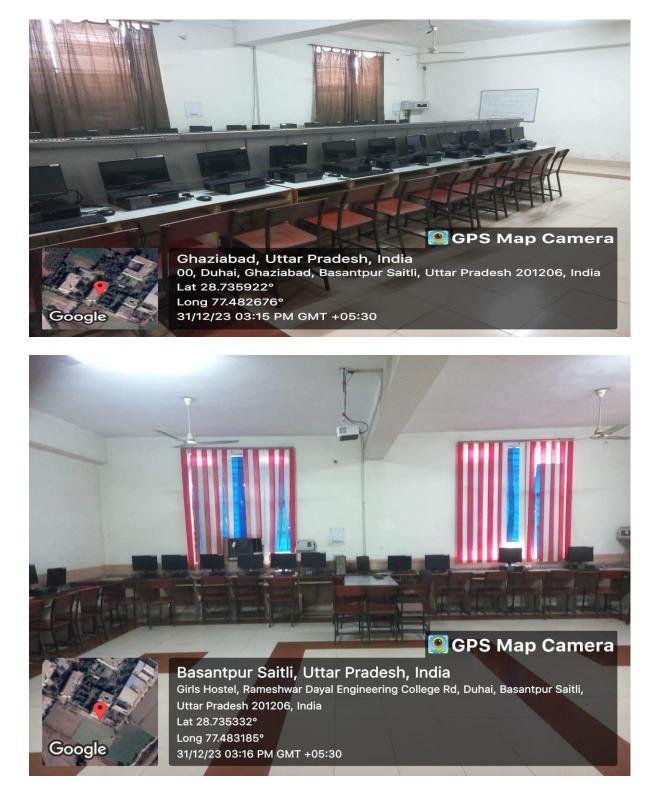









#### OOSD-LAB





## WEB DEVELOPMENT- LAB





Ghaziabad, Uttar Pradesh, India 00, Duhai, Ghaziabad, Basantpur Saitli, Uttar Pradesh 201206, India Lat 28.735879° Long 77.482646° 31/12/23 03:16 PM GMT +05:30

**GPS Map Camera** 



#### **ARTIFICIAL INTELLIGENCE.- LAB**








### **C-LANGUAGE- LAB**







#### **ELECTRONICS CAD LAB & DSP- LAB**



#### Basantpur Saitli, Uttar Pradesh, India Main Building, Rameshwar Dayal Engineering College Rd, Duhai, Basantpur Saitli, Uttar Pradesh 201206, India Lat 28.736091° Long 77.482034° 27/12/23 12:41 PM GMT +05:30


💽 GPS Map Camera





# MBA- LAB

💽 GPS Map Camera



Ghaziabad, Uttar Pradesh, India 00, Duhai, Ghaziabad, Basantpur Saitli, Uttar Pradesh 201206, India Lat 28.735922° Long 77.482676° 31/12/23 03:13 PM GMT +05:30



